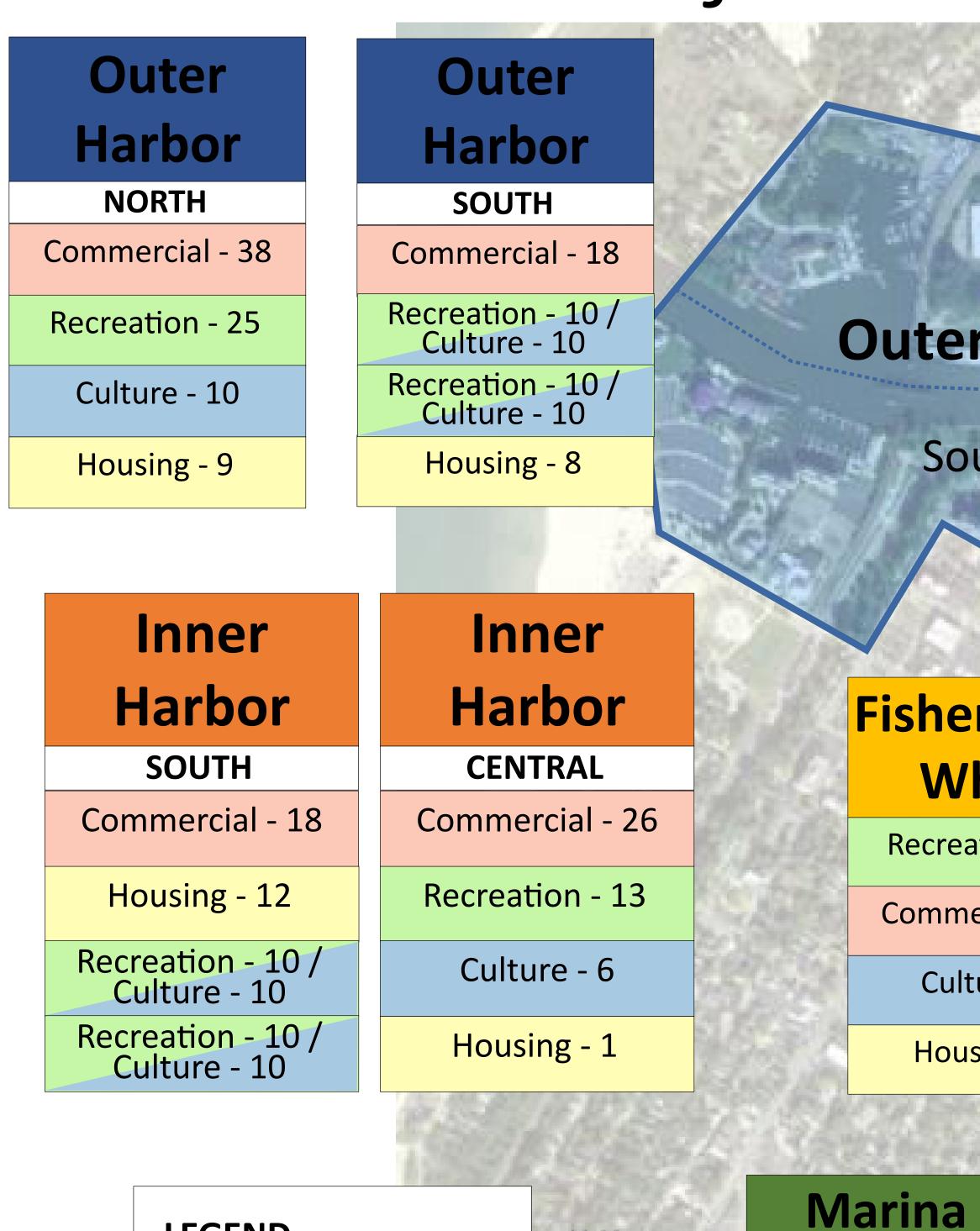

Project Study Area - Map Regions







Commercial

Culture - 4

North

Outer Harbor

North

Inner Harbor

South

Central

South

Fisherman's Wharf

Recreation - 18

Commercial - 14

Culture - 9

Housing - 6

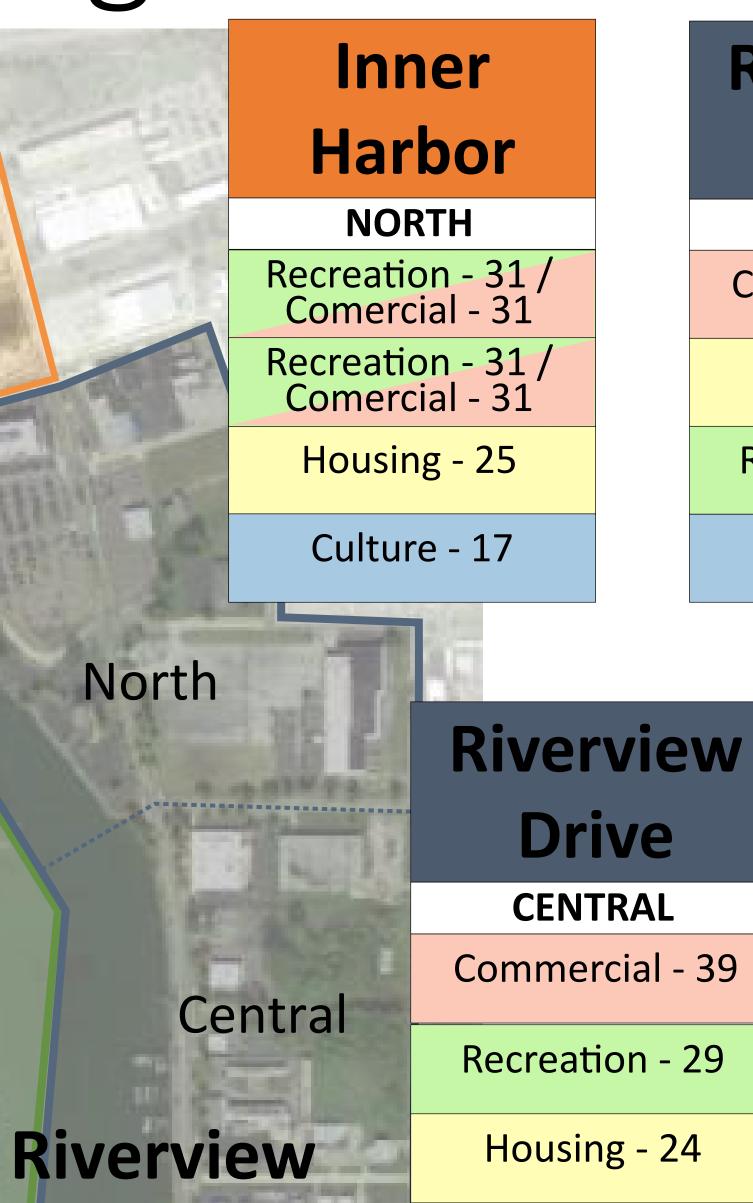
West

East

Marina Island

Fisherman's Wharf

the second second second	A contract of the second s
a	Marina
	Island
8	EAST
25	Commercial - 18
.3	Recreation - 9
- 7	Housing - 8
4	Culture - 6
the subscript of the second	the second se



Drive

South

THERE.

Culture - 13

Riverview

Drive

NORTH

Commercial - 31

Housing - 16

Recreation - 14

Culture - 10

Riverview Drive SOUTH Housing - 15 Culture - 14 Commercial - 11

Recreation - 9